





"To be smart, cities must be digital, safe and connected," said Hexagon President and CEO Ola Rollén "At Smart City Expo World Congress, we will demonstrate how our sensors and data, industry expertise and technologies and platforms empower cities to reach their fullest potential."

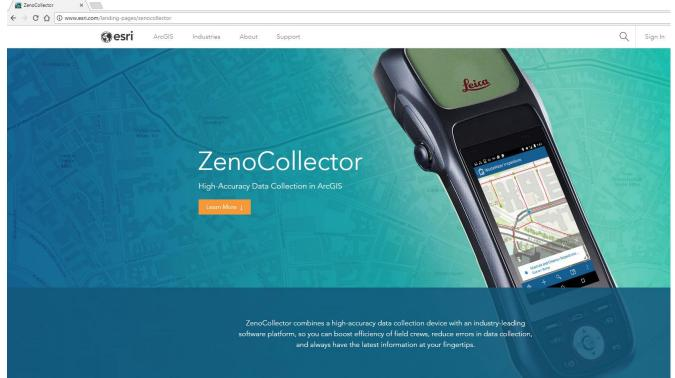








Zeno Collector - High-Accuracy Data Collection in ArcGIS





10



♠ rte.ie

City centre power cut cost up to €1m, business group says

Updated / Monday, 19 Feb 2018 16:34













Traffic lights are out of action in parts of the city centre



PART OF HEXAGON




































Leica Geosystems complete detection and underground mapping solution





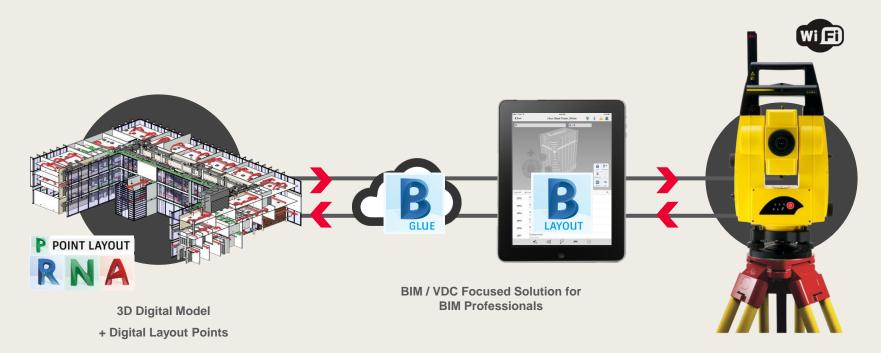








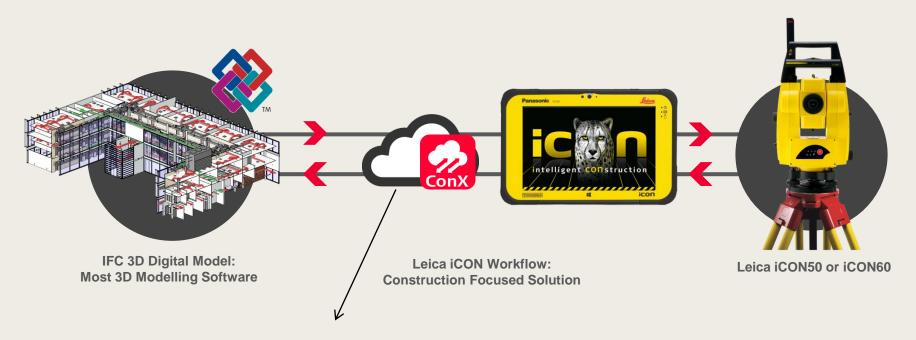




Leica iCON 50 or 60 Robot







Machine Control









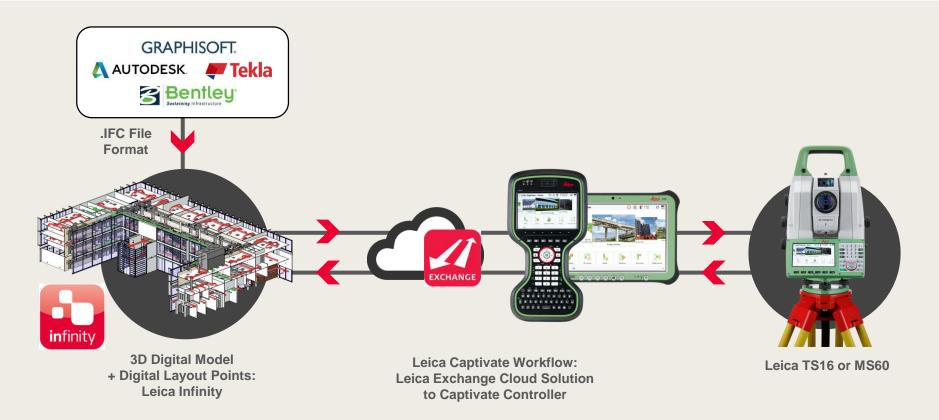























Machine Control



Drillers & Pilers

GNSS solution for drill, piling, ground stabilisation rigs.



Rollers

Achieve highest compaction quality as basis for long-lasting infrastructure projects or buildings of any kind.



Pavers & Cold Planers

Integrated paving and milling control systems that automatically provide the smoothest surfaces.






Next Gen GNSS

Leica GS18 T

"Forget the bubble"







Geosystems




Collecting accurate data quickly...













Countless possibilities

Infrastructure



Building Construction



Asset Collection



Energy



Disaster Recovery



Virtual Industrial Training



Accident Simulation



Urban Planning



Forestry/Environmental



Safety & Security






























Capture Reality

Extract Features

Build Database











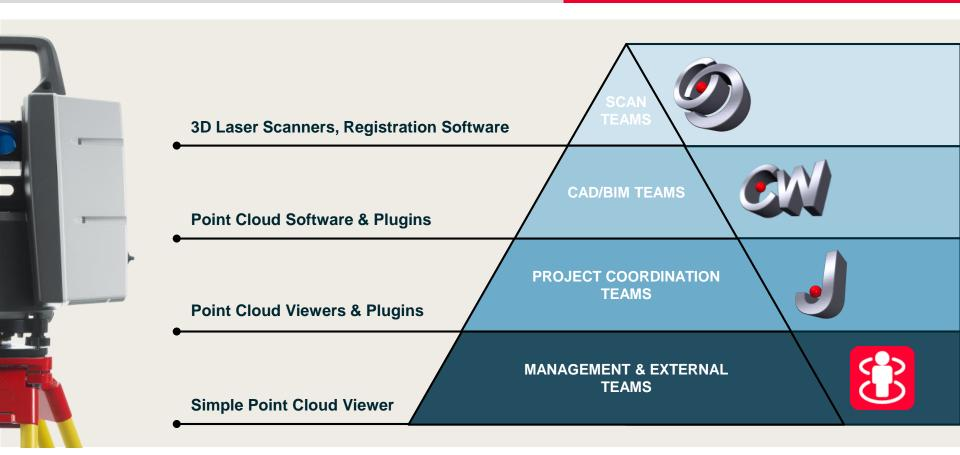


























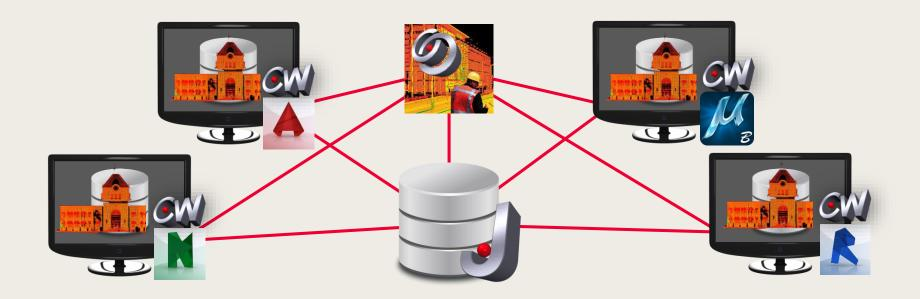








Performance: Manage: Archive: Share









INSTANT

Live image and scan data streaming < 3 min for complete reality capture 1KG 100 mm x 165 mm



SIMPLE

One button 360° activity indicator





SPHERICAL

3-camera system full dome view 360° by 300° HDR LED flash



THERMAL

Longwave infrared panorama image Broad scene temperature range High thermal sensitivity

MILLIMETER PRECISE

360'000 3D points per second Full dome 3D 360° by 300° 60 m range Invisible infrared laser Laser class 1 eyesafe





INDEPENDENT

No cables
Storage for 70+ reality captures
Battery for 50+ reality captures
Indoor and outdoor use



INDEPENDENT

No cables, MIMO wireless
Storage for 70+ reality captures
Battery for 50+ reality captures
Indoor and outdoor use

AUTOMATIC

Tilt Positioning Altitude





CLICK

Fast, secure tripod mounting upright and upside down use

BLK360 SWISS MADE



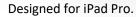







Review cloud projects Store for offline uses Take measurements Make comments Collaborate





- when it has to be right



















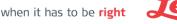




Geosystems







NEW Product Announcements









Leica Cyclone Cloud & TruView Cloud Services



Leica Cyclone MODEL VR

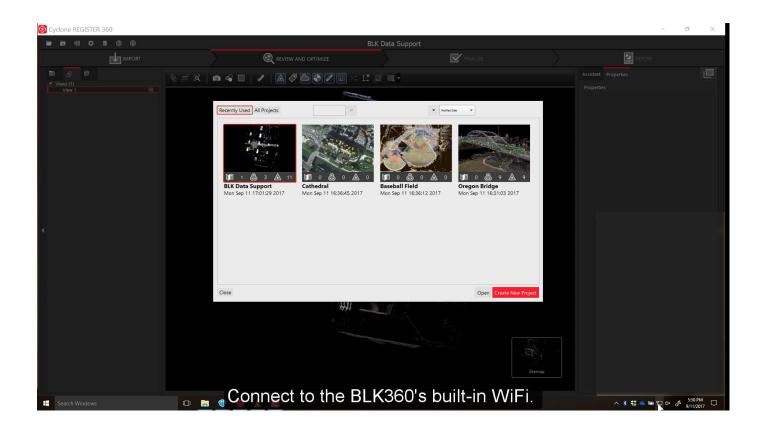




Leica CloudWorx Ultimate and CloudWorx Basic for 3DReshaper - when it has to be right












Excited to Announce...

First VR Product compatible with HTC Vive

- Publishes Cyclone Models
- Free Viewer
 - Teleportation Navigation
 - Interactive Measuring
 - Markups Simple text, shapes, arrows, etc.
 - Pick points to get Elevations & Pipe Diameters
 - Snapshots
 - GeoTags





- when it has to be right

Geosystems











TRUSTED SERVICES















Thank You



Questions?